High Road to the Middle Class Dashboard User Guide

Questions? Contact HighRoadMap@dol.gov



United States Department of Labor



High Road to the Middle Class Dashboard

- The High Road to the Middle Class dashboard highlights high road training programs (HRTPs) that have documented partnerships with industry and labor or worker organizations and which offer training in occupations directly connected to the workforce needs of Investing in America (IIA) projects (e.g., projects funded by the Bipartisan Infrastructure Law, CHIPS and Science Act, and Inflation Reduction Act).
- Specifically, programs included on this map meet the following criteria:
 - They provide training in an occupational skill or industry that is relevant to the workforce needs of Investing in America projects;
 - They leverage one or more of the following evidence-backed training models: Registered Apprenticeship, pre-apprenticeship, sector-based strategies, labor-management training partnerships, or community college-based workforce training programs; and
 - They have a partnership with an employer, multiple employers, or industry consortia and organized labor or a worker organization.
- This map only includes Registered Apprenticeship programs, Job Corps centers, active DOL discretionary grantees, and active recipients of discretionary state and federal workforce development grants.
- This map is <u>not intended</u> to be comprehensive of all high-quality programs.
- This map is <u>not intended</u> to be relied upon to identify training programs that meet the apprenticeship standards or approved occupation listings for the purposes of compliance with the Davis Bacon Act and related statutes or for the purposes of meeting the Inflation Reduction Act prevailing wage and registered apprenticeship tax credit requirements.
- This tool is intended to be an evolving resource that the Department will expand over time.

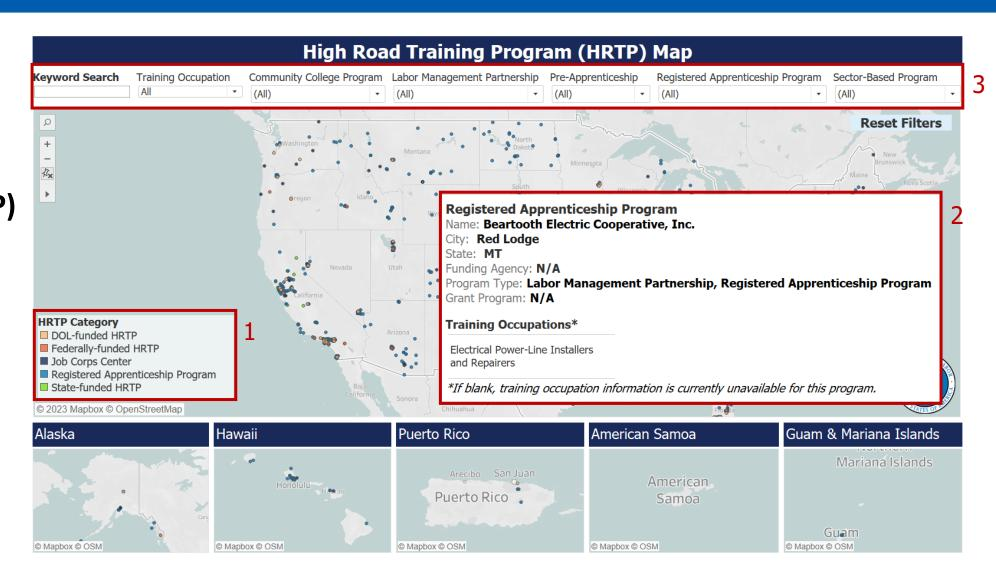


There are two modules included in the High Road to The Middle Class tool:

- The **High Road Training Program (HRTP) Map** displays HRTPs located in the United States on a map and allows users to filter those HRTPs on several parameters. This tool is intended to help identify HRTPs located across the country that are relevant to users' needs or interests.
- The Investing in America High Road Training Program Finder displays Investing in America projects to and enables users to see which HRTPs are located within a certain mile radius of a selected Investing in America project. It also allows users to filter on a number of parameters. This tool is helpful for users associated with IIA projects who are interested in identifying nearby high road training programs in occupations associated with their project.

High Road Training Program Map

The **High Road Training Program (HRTP)** Map module displays HRTPs and allows users to filter on a variety of parameters.



High Road Training Program Map Elements

- Each point on the map represents an HRTP
- Different colored points represent different HRTP Categories [box 1]
- Tooltips appear when hovering over an HRTP data point and include information on an HRTP's name, location, funding details, and training occupation(s) [box 2]

HRTP Category DOL-funded HRTP Federally-funded HRTP Job Corps Center Registered Apprenticeship Program State-funded HRTP

Registered Apprenticeship Program
Name: Beartooth Electric Cooperative, Inc.
City: Red Lodge
State: MT
Funding Agency: N/A
Program Type: Labor Management Partnership, Registered Apprenticeship Program
Grant Program: N/A

Training Occupations*

Electrical Power-Line Installers
and Repairers

*If blank, training occupation information is currently unavailable for this program.

7

High Road Training Program Map Filters

High Road Training Program (HRTP) Map										
Keyword Search	Training Occupation	Community College Program	Labor Management Partnership	Pre-Apprenticeship	Registered Apprenticeship Program	Sector-Based Program				
	All	(All)	(All)	(All)	(All)	(All)				

- Users can filter the high road training programs [box 3] shown on the map by:
 - Training Occupation: Occupational training that the grantee provides to program participants.
 - Community College Program: Whether the HRTP includes a partnership with an accredited community college, or consortium of community colleges.
 - Labor Management Partnership: Whether the HRTP is sponsored, supported, developed, or funded through a collectively bargained agreement.
 - **Pre-Apprenticeship Program:** Whether the HRTP is a pre-apprenticeship program. Pre-apprenticeships are a program or set of strategies designed to prepare individuals to enter and succeed in a registered apprenticeship (RAP), and has a partnership with at least one, if not more RAPs.
 - Registered Apprenticeship Program (RAP): Whether the HRTP is a RAP. RAPs are industry-driven, high-quality career pathway where employers can develop and prepare their future workforce, and individuals can obtain paid work experience, receive progressive wage increases, classroom instruction, and a portable, nationally-recognized credential.
 - Sector-Based Program: Whether the HRTP leverages a sector-based approach. Sector-based strategies are a systems approach to workforce development that involves a public-private partnership of multiple employers within an industry, that brings together educational institutions, economic development agencies, workforce development systems, and labor, worker, and community organizations to identify and collaboratively meet the workforce needs of that industry within a given labor market.
- Users can also use the **Keyword Search** bar at the top of the dashboard to filter the dashboard on *any* desired search term.

3



Investing in America High Road Training Program Finder

The Investing in America High
Road Training Program Finder 1
module allows users to find
relevant HRTPs that are
located within a certain
distance of IIA projects by
following three steps:

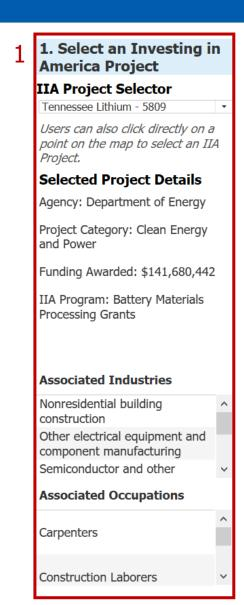
- Selecting an IIA
 Infrastructure project
- Filtering IIA projects and HRTPs
- 3. Identifying relevant HRTPs





Step 1: Select an Investing in America Infrastructure Project

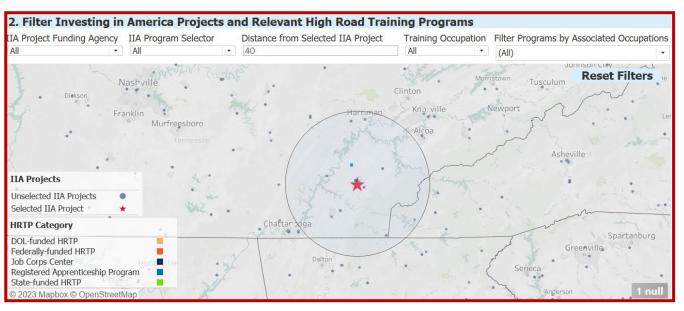
- Using the dropdown titled **IIA Project Selector** [box 1], users can select an Investing in America Infrastructure project of interest. Users can also select a project by clicking on an IIA project in the map [box 2].
- Underneath the selector are **Selected Project Details**, which includes information related to the project, like the funding agency, project category, funding amount, and IIA program.
- Also included in this sidebar are Associated Industries and Associated Occupations tables, which highlight the industries and occupations that are related to the selected IIA project.





Step 2: Filter Investing in America Projects and Relevant High Road Training Programs

- The selected IIA infrastructure project will appear on the map as a red star with a shaded buffer circle around it. Unselected
 projects are displayed as grey circles.
- High road training programs located within the buffer circle are represented as different colored squares depending on their HRTP category.
- Users can filter the dashboard on several project and HRTP parameters, including:
 - IIA Project Funding Agency: Federal agency providing funding for a specific IIA project.
 - IIA Program Selector: The name of an IIA funding/grant program.
 - **Distance from Selected IIA Project:** HRTP distance in miles from the selected IIA project. This filter changes the size of the buffer circle.
 - **Training Occupation:** Occupational training that the HRTP offers to program participants
 - Filter Programs by Associated Occupations: Filters
 the HRTP list to only display those that offer training
 in occupations listed under a selected project's
 Associated Occupations (located in the "selected
 project details" sidebar)



- The table shown below populates with HRTPs that correspond with those highlighted on the map.
- The table includes the **Distance from Project**, **Training Program Name**, **Program City**, **Program Type**, and **Training Occupation(s)**.
- Clicking on a program in the table will either take the user to the program's website (if available)
 or a pre-populated Google Search for the program.

3. Identify Relevant High Road Training Programs									
High Road Training	g Programs Within 4	10 Miles of T	ennessee Lithi	ım - 5809					
Distance From Project =	Training Program Name	Program City	Program Type	Training Occupation	More Program Information				
2 miles	Abb	Athens	Registered Apprenticeship Program	Electricians	Ø				
			rrogram	Industrial Machinery Mechanics	Ø				
				Machinists		~			

- This tool highlights training programs that may meet the workforce needs of Investing in America
 projects and have characteristics associated with high road training models. It is not intended to be
 exhaustive and does not imply an endorsement by the U.S. Department of Labor of any specific
 program or a determination that a training program meets performance or other quality standards.
- This resource is not intended to be a comprehensive or exhaustive list of high road training programs or high-quality training programs more generally. Non-inclusion should not be interpreted as a determination that a specific training program is not a high road training program.
- Please review the accompanying **High Road Training Program Documentation** for more information about the data.
- Any links to non-federal websites included in this tool provide additional information that is consistent with the intended purpose of this federal site, but linking to such sites does not constitute an endorsement by the U.S. Department of Labor of the information or organization providing such information. For more information, please visit https://www.dol.gov/general/disclaim.
- Please direct any questions to HighRoadMap@dol.gov